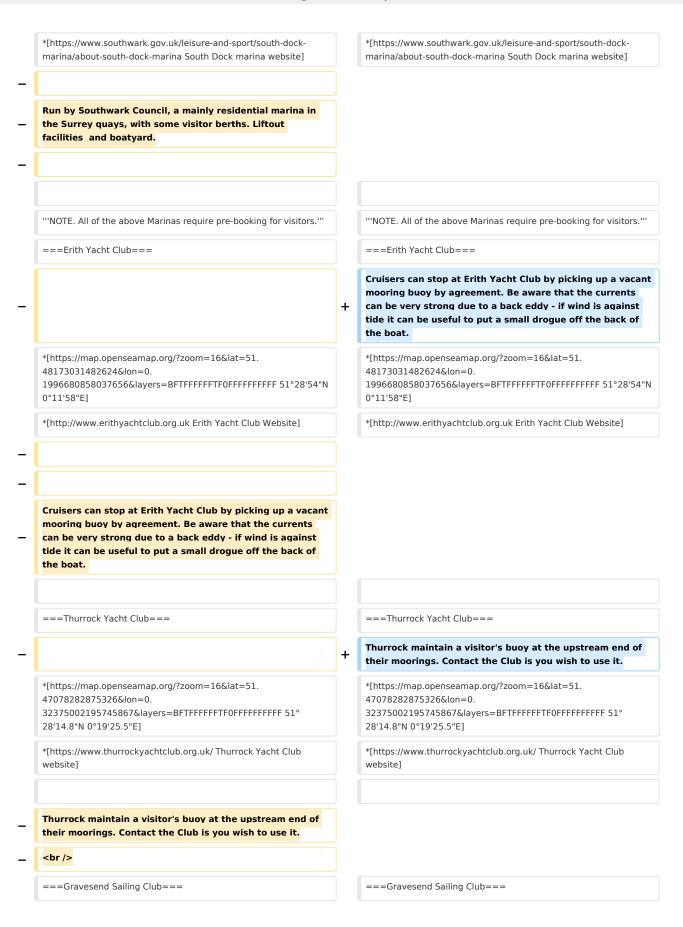
Difference between revisions of "Tower Bridge to Medway"

Revision as of 13:59, 27 March 2021 (view source) Revision as of 14:08, 27 March 2021 (view source) LionelWillis (talk | contribs) Richardphillips (talk | contribs) m (Tag: 2017 source edit) (Tag: Visual edit) Newer edit → ← Older edit Line 25: Line 25: ===St. Katharine Dock Marina=== ===St. Katharine Dock Marina=== A picturesque and well equipped marina close to Tower bridge. *[https://map.openseamap.org/?zoom=16&lat=51. *[https://map.openseamap.org/?zoom=16&lat=51. 505742305030644&lon=-0.07254626187799086 505742305030644&lon=-0.07254626187799086 *[https://www.skdocks.co.uk St. Katharine Docks Marina Website] *[https://www.skdocks.co.uk St. Katharine Docks Marina Website] A picturesque and well equipped marina close to Tower bridge. ===Limehouse Basin Marina=== ===Limehouse Basin Marina=== Sited in the old Limehouse Dock and connected to the Inland Waterways network, a mainly residential marina + with some visitor berths. Also the home of the Cruising Association. *[https://map.openseamap.org/?zoom=16&lat=51. *[https://map.openseamap.org/?zoom=16&lat=51. 50927732451562&lon=-0.037872707246778346 50927732451562&lon=-0.037872707246778346 *[https://www.aquavista.com/find-a-marina/limehouse-waterside-*[https://www.aquavista.com/find-a-marina/limehouse-watersidemarina Limehouse Basin website] marina Limehouse Basin website] Sited in the old Limehouse Dock and connected to the Inland Waterways network, a mainly residential marina with some visitor berths. Also the home of the Cruising Association. ===South Dock Marina=== ===South Dock Marina=== Run by Southwark Council, a mainly residential marina in the Surrey quays, with some visitor berths. Liftout + facilities and boatyard. *[https://map.openseamap.org/?zoom=16&lat=51. *[https://map.openseamap.org/?zoom=16&lat=51. 49592093813611&lon=-0.03204141093389086 49592093813611&lon=-0.03204141093389086

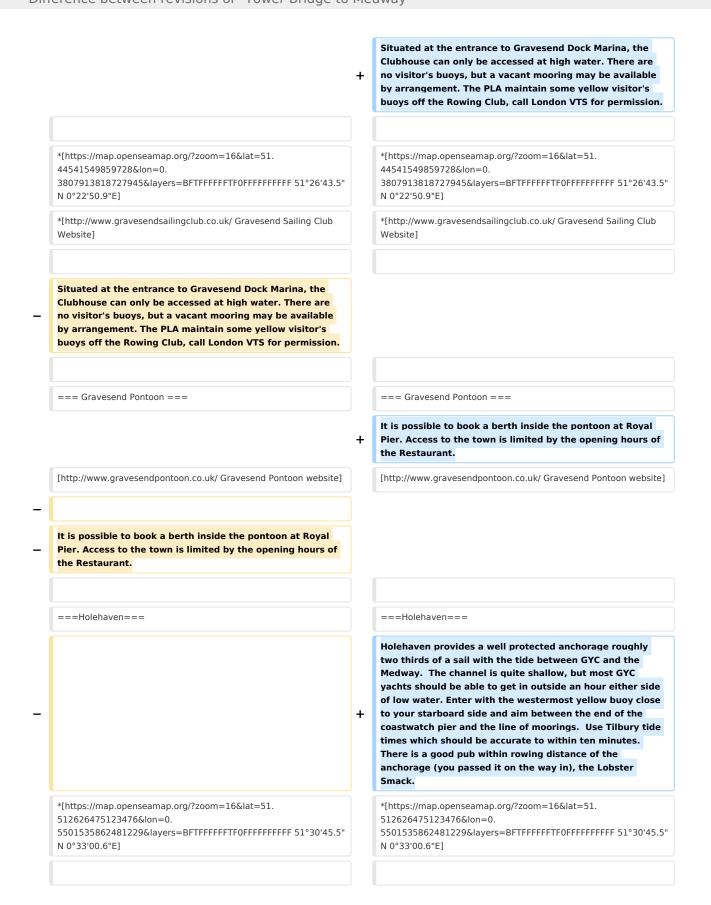
BlueSpice

Difference between revisions of "Tower Bridge to Medway"



Difference between revisions of "Tower Bridge to Medway"

BlueSpice





Difference between revisions of "Tower Bridge to Medway"


Holehaven provides a well protected anchorage roughly two thirds of a sail with the tide between GYC and the Medway. The channel is quite shallow, but most GYC yachts should be able to get in outside an hour either side of low water. Enter with the westermost yellow buoy close to your starboard side and aim between the end of the coastwatch pier and the line of moorings. Use Tilbury tide

times which should be accurate to within ten minutes. There is a good pub within rowing distance of the anchorage (you passed it on the way in), the Lobster Smack.

[[Category:Passage Planning]]

[[Category:Passage Planning]]

Revision as of 14:08, 27 March 2021



Contents	

1 Video	. 5
2 Moorings and Marinas	. 5
2.1 St. Katharine Dock Marina	. 5
2.2 Limehouse Basin Marina	. 5
2.3 South Dock Marina	. 5
2.4 Erith Yacht Club	. 5
2.5 Thurrock Yacht Club	. 6
2.6 Gravesend Sailing Club	
2.7 Gravesend Pontoon	. 6
2.8 Holehaven	. 6



Video

Navigating the tidal Thames - barrier to estuary

A personal view of passage making from the Club to the Medway by Past Commodore Lionel Willis.

Moorings and Marinas

St. Katharine Dock Marina

A picturesque and well equipped marina close to Tower bridge.

- 51°30'20.7"N 0°04'21.2"W
- St. Katharine Docks Marina Website

Limehouse Basin Marina

Sited in the old Limehouse Dock and connected to the Inland Waterways network, a mainly residential marina with some visitor berths. Also the home of the Cruising Association.

- 51°30'33.4"N 0°02'16.3"W
- Limehouse Basin website

South Dock Marina

Run by Southwark Council, a mainly residential marina in the Surrey quays, with some visitor berths. Liftout facilities and boatyard.

- 51°29'45.3"N 0°01'55.3"W
- South Dock marina website

NOTE. All of the above Marinas require pre-booking for visitors.

Erith Yacht Club

Cruisers can stop at Erith Yacht Club by picking up a vacant mooring buoy by agreement. Be aware that the currents can be very strong due to a back eddy - if wind is against tide it can be useful to put a small drogue off the back of the boat.

- 51°28'54"N 0°11'58"E
- Erith Yacht Club Website

Thurrock Yacht Club

Thurrock maintain a visitor's buoy at the upstream end of their moorings. Contact the Club is you wish to use it.

- 51°28'14.8"N 0°19'25.5"E
- Thurrock Yacht Club website

Gravesend Sailing Club

Situated at the entrance to Gravesend Dock Marina, the Clubhouse can only be accessed at high water. There are no visitor's buoys, but a vacant mooring may be available by arrangement. The PLA maintain some yellow visitor's buoys off the Rowing Club, call London VTS for permission.

- 51°26'43.5"N 0°22'50.9"E
- Gravesend Sailing Club Website

Gravesend Pontoon

It is possible to book a berth inside the pontoon at Royal Pier. Access to the town is limited by the opening hours of the Restaurant. Gravesend Pontoon website

Holehaven

Holehaven provides a well protected anchorage roughly two thirds of a sail with the tide between GYC and the Medway. The channel is quite shallow, but most GYC yachts should be able to get in outside an hour either side of low water. Enter with the westermost yellow buoy close to your starboard side and aim between the end of the coastwatch pier and the line of moorings. Use Tilbury tide times which should be accurate to within ten minutes. There is a good pub within rowing distance of the anchorage (you passed it on the way in), the Lobster Smack.

• 51°30'45.5"N 0°33'00.6"E